2 Paring St.	[Connecticut State Archives, RG 6, Certified Voting Records, Vol 34.] Image courtesy of the Connecticut State Library]
Nov 1884 3 68 8 16 3	Nov. 1884 C. H. B. H. H. H.
District 3 3 3 3	District 2 3 8 3 5
Mr. 1 / 3 / 3 / 3 / 3 / 3 / 3 / 3 / 3 / 3 /	No. 1. 1 3 1 3 1
1 1 2 1 2 1 1 1 1 1 1 1 1 1 1 1 1 1 1 1	My Holy Carlo
Hartford bo	Tolland Co.
Mariford 4571 5304 108 55	Folland 134 122 1 7 1
Avon 123 106 11 1	Andore 65 58 1
Perlin 249 292 151	Bolton 51 45 3
Floomfield 146 198 y	Dolumbia 85 96 1
Pristol 651 683 326	Coventry 219 198 416
Furlington 101 144 1	Ellington 165 147 3
Canton 307 249 3 2	Stebron 178 99 4
East Granby 81 109	Mansfield 193 168 210
Bast Hartford 448 439 11	Domers 168 137 4
East Window 300 284 8	Stafford 412424 25
Enfectel 720 503 138	(Umion) 67 43 3
Farmington 346 324 5	(Vernon 779587 527
Glastonburg 402417 12	Willington 153 57 3
Tranby 198 155 3 1	27442211 12104 1
Hartane 105 85 11	2774 20 6 6 12 10 7 /
Manchester 680 453 931	
Marlborough 35 40 2	
New Britain 1500 1586 2245	
Mewington 107 81 Plainville 239 194 8 24	
Rozky Hill 110 118 13	
Simsbury 272 218 3 6	
Southington 630 658 24 8	
South Winder 194213 8	
Suffuea 408333 4	
Metherspiece 252 140 1 4	
Window 317322 213 1	
Window 217322 213 1 - Window Locke 160 295 1 2-	
1384514074225303	
16589 1 (28 5 237 40	

the state of the s	[Connecticut State Archives, RG 6, Certified Voting Records, Vol 34.] Image courtesy of the Connecticut State Library]
Nov. 1884 1. 36 18 18 18 18 18 18 18 18 18 18 18 18 18	Nov. 1884. 1 1884
10 1100 11 10, C. C. D.	
District 3 3 3 3 3 3	District 3 200
1102 BBBBBBBBBBBBBBBBBBBBBBBBBBBBBBBBBBB	No2. 3 3 3 3
Trew Haven & Street	Middlesel & & &
Dounty,	County.
New Haven 8873 6354149 73 12	Middletown 1246 1089 72-74
Peacon Halls 18 62-30	Staddam 283 251 4 4
Bethamy 108 39 9 1	Chatham 206 190 7 43
Branford 409 333 14 3	Chester 88 198 2 6
Cheshine 226214 25	Olinton 144 205 2 4
Derby 13861480 13 15	Gromwell 151 213 3
Back Haven 115 143 2 1	Dyrham 100 112 2
Juilford 271 341 133	Gast Waddam 249 357 25 14
Standen 335 333 5 18 Madison 142 225 6	Steel 241 298 10 Keillingworth 108 69
Moniden 1968 1972 14350 1	middle field 63 115 1 23
Middleburg 41 79 17	Old Daybook 112 155 2
Moilford 459 380 216	Portland 27537217
Naugatuck 434367 160 4	Sanbrook) 86 229 3 4
North Thanford 98 122	West brook 86 124 1 13
North Haven 131 192 29	34383947118212
Change 322381 6 4	2 1 6 2 1 11 . N. 312
Offord 124 111 1 Prospect. 46 65 5	
Deymour 223 360 2 4	
Southbury 142 160 y	
Walling ford 615 449 413	
Materbury 2546 2286 52-16	
Woodbridge 63 115	
Woodbridge 63 115 19157 16896 600340 12 1	
2438 3577 118 212	

1 family si	etern E.	[Connecticut State Archives, RG 6, Certified Voting Records, Vol 34.] Image courtesy of the Connecticut State Library]
Nov. 1884 / 1903	Nov. 1884 1 200	
District 300 36	District & 33	
A. v. 3 & 3 3 3 3 3	No3	
New London & Fig.	Ole 1 Balling	
	Windham 1	
County.	Dounty 3	
New Loondon 949 1101 39 102 1 Nouvich 2214 1414 142 83	Ashford 112 169 14	
Bozrah 88 64	Panterbury 145 132 2	
Colchester 311 243 18	Chaplin 81 40 3	
East Lyone 185 146 9	Bastford 100 88 8	
Franklin 82 54 1	Nampton 102 62 1:	
Friswold 278 160 30 5	Killingly 698 383 16 14	
Tyoton 553 564 25 48	Clainfield 427252 8	
Lebanon 264 116 1 12	Pomfiet 175 76 26 Putnam 487 296 715	
Loedyard 150 116 2	Gutnam 487 296 7 15	
Lisbon 60 78 1	Scytland 83 52 4 3	
Lapone 125 104 10	Sterling 100 98 3 8	
Montville 269 242 8 4 Northe Stonington 264 166 6	Showhen 343 144 1 14 Windham 488 602 1 34	
Old Lypne 119 146 1 1	Windham 788 602 1 34 Woodstock 359 165 15	
Preston 281 315 3 4	4131268639143	
Salem 16 54 5	42,36 26986 39 143	
Sprague 135 98 37		
Storington 403 680 650		
Voluntoun 139 56 17 1		
Waterford. 204 286 17		
7469 6572216378 4231 2686 39 143		
11700 9258 255521		

Left of the state	[Connecticut State Archives, RG 6, Certified Voting Records, Vol 34.] Image courtesy of the Connecticut State Library]
Nov 1884 9 11 (10 18 11 11 11 11 11 11 11 11 11 11 11 11	Mov. 1884.
Mistrice & Barrier	District 3 3 8 18 18
Mo H.	No 4 3 3 3 3 3 3 3 3 3 3 3 3 3 3 3 3 3 3
Fairfield & Paintield	Litchfield & Billion Ph
County	Lounty.
Bridgeport 3745 3306 56 52 1 1	Litehfuer 409 306 9
Farificial 401 403 20	Parkhamster 138 160 11 2
Pethel 302381 7 6	Sethlehem 70 102
Brookfield 140 119	Ridgewaler 122 41 2
Danbuy 1456 1348 56 82	Ranaan 155 118 11
Darien 200 218 1	Colebrook 113 106 6
Caston 120 134 3	Cornwall 221 125 12
Greenwich 808 804 12 3	Hoshen 111 92 18
Hountington 301 364 1 13	Harwinton 47 138 15
Monote 116 150 10	Kent 195 147 6
New Canaan 262310 214	mours . 86 64 4
New Fairfield 106 79 2	new Haufon 237 329 16
Newtown 545 250 3	Men Milford 581 392 10
Norwalk 1319 1603 29 144 1	North Canasa 214 120 28
CEading 139 184 2	norfolk 113 187 13
1 Ridgefied 199 310 1 1	Bymouth 235 230 11 7
Sheiman 78 112 4	Rolowy 126 116 1
Stamford 11741190 922	Dalisbury 491 295 3 1
Stratford 451 540 2 6	Shaw 324224
Frumbull 179 158 17	Thomaston 239 432-15-18
Weston 110 95 1	Forington 283 635 4 2
West-port 437273 9 4 2	Marien 47 88 1
Willow 198210 5	Washington 214 184 6
12789125B3 190 400 1 1 2 5437 5790 108 202 18526 18373298 602	Matertown 185 246 3
18526 18373298 602	Winchester 573 635 65 25
	Moodbury. 145 242-426
	57375790 108 202 7 2 51,0% 51,00 108 202 7 2

[Connecticut State Archives, RG 6, Certified Voting Records, Vol 34.] We the undersigned having canvassed the Geturns of the presiding officers of the alectore meetings in Sowns Districted of This State, hereby declare the following named person selected members of the High, Congress of the Miniter District No. 1. John C. Suck " 2 Schaffer L. Mitchell
" 3 John J. Wait
" 4 Edward H. Seymour. D. War Inches Secretary of State

Alfred R. Goodrich Treasurer

MMKN TOWN Comptroller

0 2 3.4, 3 3	134
in the state of th	A LEG .
Nov 1886. 2 30 H. 3 M. 3 M.	Nov 1886 & 3 9 9
	Nov 1886 District
District Right Bank	District 7 3 3
0.0 V. 2 8 8 8 8 8 8 8	No. 1- 1 2 2 2 2 2 2 2 2 2 2 2 2 2 2 2 2 2
300000	7795
Martford Oo.	Tolland lo.
Nattford 41844495720115	Folland 116 142 8
Avon 108 111 8 7	Andover 55 58 5
Serlin 214 268 232	Bolton 51 67 6
Bloomfield 138 187 161	Columbia 80 83 3
Ssistol 628 667 158	Coventry 180 202 30
Suslington 92 141 4	Ellington 115 161 1 12
Danton 273 241 14	Rebion 143 99 9 Mansfield 197 123 29
East Granby 82 95 1	Somers 152 113 4
East Mindsor 252 279 18 10	Stafford 301 368 55
Enfield 609 455- 158	Union 58 47 9
Tarmington 347 311 17 3	Vunon 676 517 97 81
Glastonbury 387 398 422	Willington 116 59 10
Granby 197 150 2	2240203998261
Hartland 78 74 2	
Manchester 546 479 29 68	
Marlborough 41 37 2	
New Britain 1217 16.88 5700	
Hevington 98 88 5	
Plainville 210 199 31	
Gochy Hill 93 139 15	
South at 15 186 226	
Southington 541 536 7953	
Suffield 352 255 22	
Mest Hartford 215 - 82 4	
Wethersfield 215 119 13	
Methersfield 215 119 3 1 Mindsor Locks 162 281 211	
Windsor Locks 162 281 211	
12308 12859280727 4 2 1 1	
	[Connecticut State Archives, RG 6, Certified Voting Records, Vol 34.] Image courtesy of the Connecticut State Library]

3 7 2 3	3/3/
1 2 2 3 3 3 N	of his his
Nov. 1886 & H 32. 2	Nov 1886 District District Dis 2.
	Nov 1886 9 18 20
District 3 3 3 3 3 4	Man of Sain
No. 2 mg Things	2 2 2 2 2 2 2 2 2 2 2 2 2 2 2 2 2 2 2
40 40 40 40	Min a da d
New Havenbo	Middlesex Co.
New Havery 5255 7090 457 326 12	Middletown 880 102480 73
Beacon Falls 43 31 35	Maddam 229 261 20
Gethany 24 90 3 4	Chatham 172 209 41
Granfold 295 378 23 8	Ohester 157 95 26
Oheshiro 196 220 23 Derby 1339 1111 10253	Olinton 170 139 20 Oromwell: 170 172 2
Eget Staven 115 106 12	Durham 111 97 7
Guilford 315 220 656	East Naddam 316 176 20 19
Namden 288 267 419	Esset 244 234 37
Madison 198 95 6	Killingworth 51 96 17
Meriden 1620 1791 306180	Middlefield 106 46 1836
Moddlebury . 73 23 14	Old Saybrook 139 106 6
Milford 327 413 220	Cottand 354 224 219
Mangatuek 223 239386 12	Oaybrook 187 78 24
North Branford 107 78	Mestbrook 106 65 16
North Skaven 145 81 358	33923021-120363
Orange 372323227	
Oxford 80 113 9 Prospect 65 39 3	
Seymour 144 283 9 42	
Southbury 132 125	
Walling ford 393 508 32	
Waterbury, 1986 1989 17272	
Wolcott 59 36	
Novobridge 98 39 19	
1401015708152997312	
	[Connecticut State Archives, RG 6, Certified Voting Records, Vol 34.]
	Image courtesy of the Connecticut State Library]

Mov 1886  District  Mo 3  Mo 3  Mo 3	Mov. 1886  District  Mon. J. Main.  Seminary  Mon. J. Main.  Mon. J. Main.
New London Co	Windham Co.
New London 890 874182	Brooklyn 147 111 23
Nauviel 16821711138 7	Ashford 77 138 17 Canterbury 109 154 3
Soziah 80 64 4	Canterbury 109 154 3
Colchester 303 239 23	Chapline 62 57 6
East Lyme 179 146 16	Eastford 83 78 11
Griswold 214 204 15 3	Allingly 563 304 47 1
Groton 439 488 69	Clainfield 305 254 13
Lebanon 181 106 38	Comfret 144 72-17
Sedyard 104 116 21	Outnam 379 279 32 26
Lighon 48 84 3	Scotland 58 45 14 Sterling 116 69 11
Syme 101 97 17	Thompson 231 181 9
Mantville 259 246 9	Mindham 642 63879
Marsh Stornington 219 182	Woodstock 263 104 33
Old Lyme 69 136 7 Preston 208 293 12 1	32582539319 1 2 6
Balen 72 50 6	
Sprague 138 113 4	
Storington 545 667 88	
Voluntown 122 67 7	
Waterford 185 243 83	
6108 6179 747 7 3 1	
	[Connecticut State Archives, RG 6, Certified Voting Records, Vol 34.]
	[Connecticut State Archives, RG 6, Certified Voting Records, Vol 34.]  Image courtesy of the Connecticut State Library]

Mile of Brigham 1866.  Sect 18. Angland Mile of Brigham 1866.  Sect 18. Angland Mile of Brigham 1866.  Sect 18. Angland Mile of Brigham 1866.	Reserved Ministral 1968 A. O. D. H. Standard Ministral 1968 A. O. D. H. Change of John Standard 1968 A. O. D. H. Change
Fairfield 60  Bridgeport 26412932412120  Danbury 1162 1259 51 161  Bethel 343 382 30  Broonfield 108 113 - 3  Danien 184 199 5  Easton 119 84 4	Ditchfield bo.  Ditchfield 34 39 1  Barkhamsted 120 134 2 9.  Bethlehem 90 69  Bridgewater 42 100 3  Canaan 88 155 18 1  Dolebrook 91 120 8
Jainfield 322 355 15 Greenwich 752 670 11 1  Muntington 350 2374820  Monwe. 130 122 7 7  New Canaan 312 263 230  New Fairfield 56 104 4	Cormoall 73 211 21 Elashen 80 98 4 9 Hawinton 109 52 21 Morris 52 76 8 1 New Harford 276 230 20 New Milford 344 533 18
Gidgefield 316 155 1 Sherman 113 56 6 Stamford 1080 10.08 57 Straiford 464 369 37 39 3	North Canaan 119 201 2 2 North Canaan 119 201 2 2 Norther 169 80 16 Olymouth 224 145 25 26 Oalisbury 110 122 1 Sharon 189 279 5
Neston 111 94 6 Nestport 264 310 11 Willow 219 172 10 11017 1085 755 9 6 9 5 1 1 3	Thomaston 325 168 8234  Tonington 516 341 31  Warren 52 78 2  Mashington 193 181 9  Matertown 221 172 18 5  Minchester 576 622 34  Novdbury 187 186 41
	[Connecticut State Archives, RG 6, Certified Voting Records, Vol 34.] Image courtesy of the Connecticut State Library]

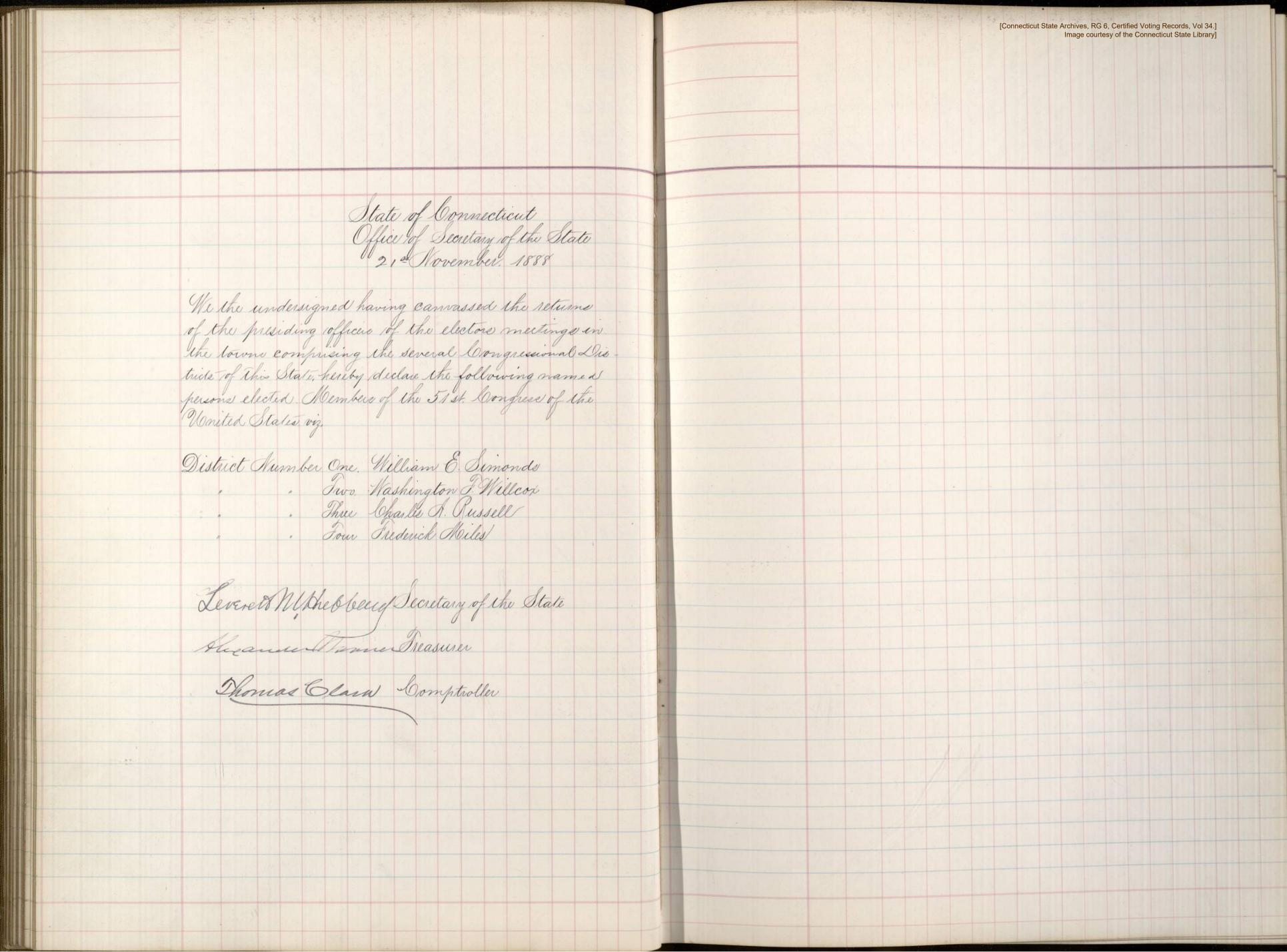
State of Connecticut Office of Secretary of State November 13th, 1886. Me the undersigned having canvassed the returns of the presiding officere of the electors meetings in the Cowns Comprising the several Congressional Districts of this State hereby declare the following named Jusone elected Members of the 50 ch. Congress of the United States, viz: District Mumber One. Robert J. Vance
"Invo. Carlos French
"Three Charles of Gussiele
"Tour Miles J. Granger Decretary of State Valentine B. Chamberlain Freasurer LI mems on Comptroller [Connecticut State Archives, RG 6, Certified Voting Records, Vol 34.] Image courtesy of the Connecticut State Library]

En fath mond	[Connecticut State Archives, RG 6, Certified Voting Records, Vol 34.] Image courtesy of the Connecticut State Library]
Nov. 1888 6 19 19 19 19 19 19 19 19 19 19 19 19 19	Nov. 1888 B.
01.00. 1888 60. 92. 2 2 2 3 3	0100.
District & Sing & Ball & Ball	District & 13
Oko. 1. The standing of the st	No. 1. Bank
2 And and 200	The state of the s
Mareford Co.	Folland Co.
Martford, 5457 5406 131 16 1	Folland 136 129 15
avolv 119 137 5 1	Andover 62 5/ 2
Derlin 277 285 22 1	Bolton 57 64 4
Bloomfield 150 202 10	Columbia 86 92 6
Bustol 777 756 65 Bustington 100 163 7	Coventry 232 213 18. Ellington 135 176 18
	Ellington 135 176 18 Nebron 148 108 14
Canton 316 243 8 East Granby 87 110 2	Mansfield 254 155 28
East Startford 496 416 15 1	Somers/ 176 125 13
East Windsor 324 309 8	Stafford 412 430 49
Enfield 714 549 71 2	Udnion 60 52 9
Harmington 333 347 13	Vernon 832 762 43
Glastonbury 442 451 24 4	Willington 135 73 5
Tranky 196 149 12	2725 2430 224
Hartland 95 41 3	
Manchester 778 555 58 1	
Marlborough 36 51 2	
1/100 Bitain 1687 1908 118 3	
Newington 100 98. 6	
Rocky Hill 116 131 2	
Sinsbury 242 17/26	
Southington 705 614 31	
South Mindsor 194 196 17	
Dufuld 413 328 18 1	
West Hartford 281 119 2	
Wethersfield 280 138 2	
Hindsor 331 315 41 6 Hindsor Locks 209 299 6	
Il Wdeor Loache ) 209 299 6	
15530 15012 755 33 1 1 2 1- 1 1 1 1 1 1 1 1 1 1 1 1 1 1 1	
18255 174 42	NEW .
15530 1801275533 1 1 2 1 1 1	2725 2480 224
4000 1160 2 1 5	

The state of the s	[Connecticut State Archives, RG 6, Certified Voting Records, Vol 34.] Image courtesy of the Connecticut State Library]
Nov. 1888 9 1 1 1 1 1 1 1 1 1 1 1 1 1 1 1 1	Nov. 1888 9 6 5
District 3 20 3 3 3 6 5 6	District 3 40 3
No. 2. High the state of the st	No 2. Ministra
P. W. & O. B. & L. & L.	Jag of a
New Havenbo.	Middlesex Co.
New Haven 7881 9625272 12	Middletown 1330 1352 61 2
Beacon Talls 42 31 4	Staddam 260 273 3
Bethany 42 94 3	Chatham 199 221 42
Branford 365 474 14	Chester 176 110 27
Cheshire 226 232 20	Clinton 227 125 10
East Staven 121 102 4	Cromwell 134 171 2
Cast Staven 121 102 4	Durham 114 98 10
	East Saddam 344 249 17
	Killingworth 66 104 9
Madison 218 148 11 Meriden 2387 2435 102 1	Middlefield 122 48 23
Moenden 2387 2435 102 1 1 1 Middlebury 70 44 14	Old Saybrook 162 137 3
Moilford 416 440 12 3	Postland 492 271 5
Naugatuck 624 505 26	Saybrook 214 104 17
North Branford 119 95 6	Westbrook 125 100 12
North Staven 234 107 53	4379 3593 266 2
Orange 477 370 20 1	
Oxford 108 113 7	
Staspect 72 36 6	
Ogymour 447 235 26	
1 Southbury 158 133 4	
Hallingford 541 690 33	
Water berry 2659 3111 120 3	
Wolcott 61. 44 3	
Moodbiedge 122 64 8 19782 21366 889 8. 1 2 1 1 1	
And there as 4379 3593	
Marco average and a series of the series of	4579 3573 266 2 505 350 5
1978221366 889 8 1 2 1 1 - 1	

The same of the sa	[Connecticut State Arc	chives, RG 6, Certified Voting Records, Vol 34.] nage courtesy of the Connecticut State Library]
Nov. 1888 3 8 8 8	Nov. 1888 9 2. de m	
District 3 3 8 8	Nov. 1888 District	
No. 3. 13 13 13 15 15 15 15 15 15 15 15 15 15 15 15 15	Mo. 3.	
the Hadipa	a hada	
New Dondon Co	Windham Co.	
New Loondon 1179 1306 141	Brooklyn 163 163 19	
Nouvich 21662213 86	Fshford 109 130 12	
Sozrah 93 120	Ognterbury 112 140 13	
Colchester 298 266 16	haplin 80 63 4	
Oget Doyone 216 184 19	Eastford 90 79 8	
Franklin 81 56 8	Hampton 86 67 4 Killingly 693 474 41	
Guerold 279 262 6 Genton 603 616 52	Plainfield 413 302 12	
Lebanon 239 130 30	Pomfret 174 78 18	
Ledyard 114 140 9	Putnam 531 415 28	
Liebon 54 84 3	Scotland 72 46 16	
Loyane 132 107 9	Sterling 117 92 10	
Montville 267 302 9 2 1	Thompson 369 219 10	
North Stonington 238 143 2	Windham 799 776 68 1	
Old Soyane 102 158 7	Noosstock 329 153 34	
Preston 274 338 12	41363197297	
Falem 83 56 2	Lu 317 3197	
Sprague 84 118 5		
Stonington 683 794 89		
Voluntown 149 61		
Waterford. 240 311 46		
7574 7765 531 2 1		
Murdham 4136 3197		
11710/09/2		
	4136 3497 297 1	
1 1/0 H&R 1/0 H&R 1/0	86 76 6	

mon mon	[Connecticut State Archives, RG 6, Certified Voting Records, Vol 34.] Image courtesy of the Connecticut State Library]
Nov. 1888 3 2 2 2 2 2 2 2 2 2 2 2 2 2 2 2 2 2	Nov. 1888 2 2 2 2 2 2 2 2 2 2 2 2 2 2 2 2 2
	2 2 3 13
District & Boll & 3	District 3 7 2 3 3
Man John of Home of the State o	No. 4 B EN B B
et de fet a d	12 62 63 64 60 C
Fairfield Co.	Ditchfield Co.
Bridgeport 4207 4829 89 27 1	Ditchfield 291 444 28
10anbeury 1936 1891 151	Barkhamsted 152 124 2
Bethel 442 296 16	Bethlehem 8y 68 8
Brookfield 119 128 1	Bridgewater 43 121 6
Darien 238 249 2	Carlaan 123 130 20
Caston 138 98 5	Calebraak - 99 125 3
Fairfield 400 424 20	Cornwall 135 171 22
Greenwich 833 942 23	Jashen 95 104 11
Stuntington 444 318 41	Marwindon 1213 81 37
Monrol 125 137 6	Kent 160 161 12
New Canaan 316 266 31	· Moons 58 97 6
New Frainfield 40 95 3	New Hauford 311 234 13
Newtown 215 613 5	New Milford 466 608 10
Mouvaek) 1952 1580 128	Narfock 206 97 15
Gedding 193 133 2	North Canaan 162 209 5
Aldgefield 311 190 2	Plymouth 240 212 55 1
Sherman 108 78 3	Roybury 120 131 3
Stanford, 1517 1475 60	Salisbury 339 413 7 1 Sharon 242 306 6
Stratford 619 511 17 Tumbull 152 174 8	Thomaston 434 268 25 1
Meston 116 82 9	Torring Non 665 412 33
Westfrost 301 476 12	Warren 77 50 3
	Washington 188 201 13
Willon 213 189 10 149651517464427 1 1	Watertown 257 215 21
149651517464427 1 1	Ninchester 719 633 42
7.6.19 8.13.11 48	Woodbury 246 185 41
	6038 5803 447 1 1
Parfiel Ce 1495515174	1 DAD 50 10.11 10.10 9
Liotiques G 6038 5803 21003 20977.	DIE THE CONTRACTOR OF THE PARTY
21003,20977-	
The Outer is	
RHO	

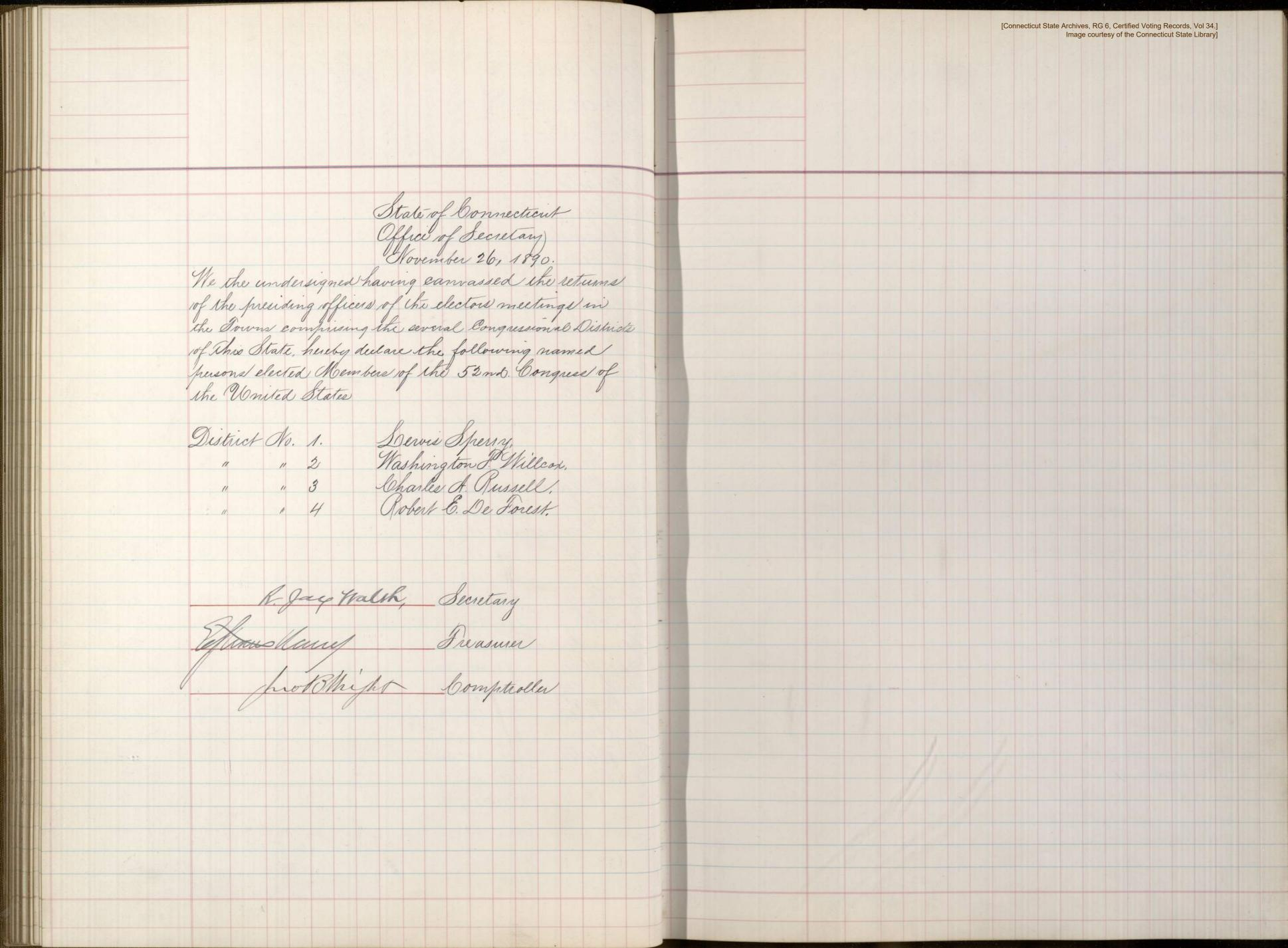


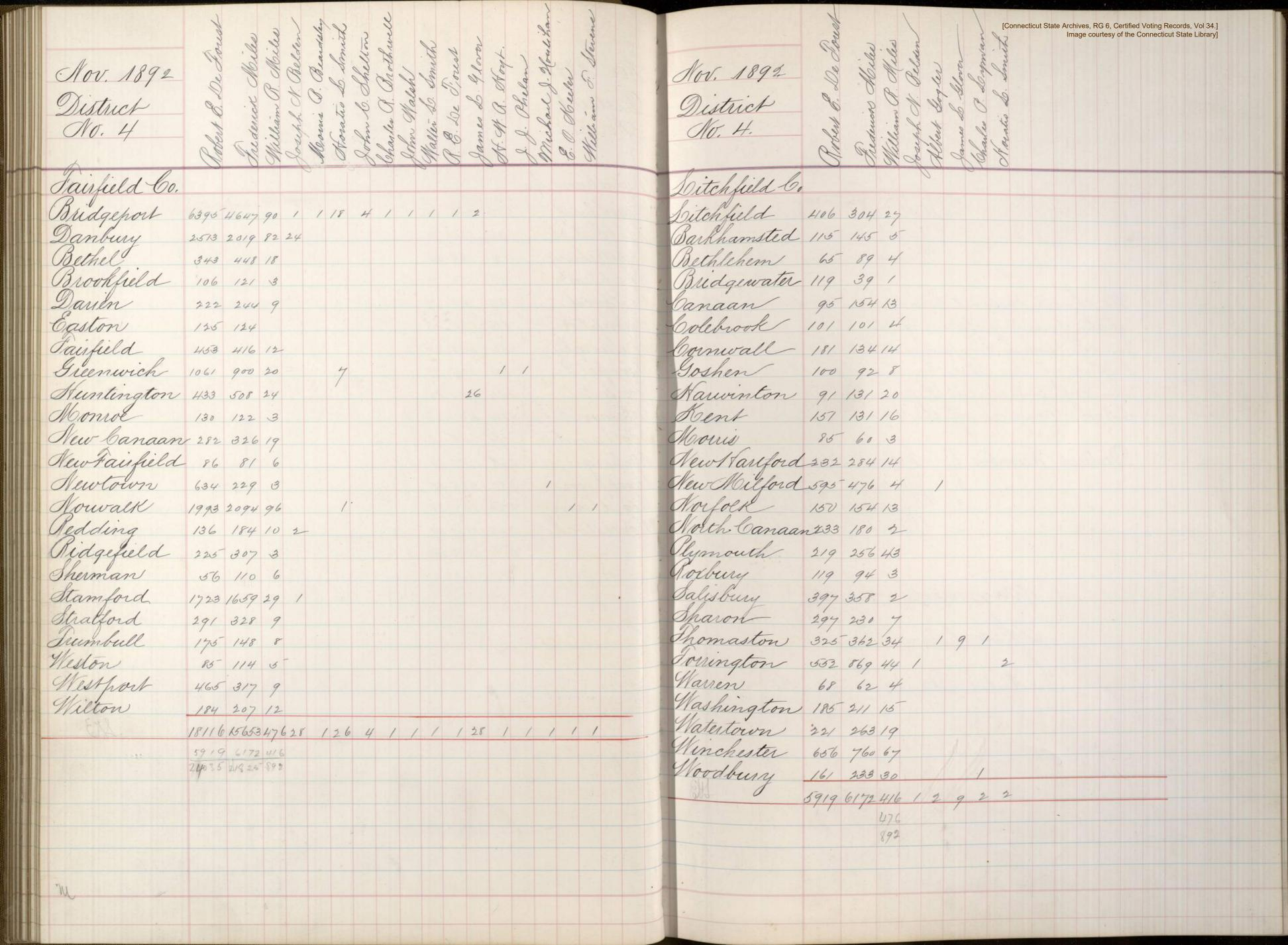
monde monde	[Connecticut State Archives, RG 6, Certified Voting Records, Vol 34.] Image courtesy of the Connecticut State Library]
Nov. 1890. La Ros 3 18 18 18 18 18 18 18 18 18 18 18 18 18	Nov. 1890. 6. 80. District 2.33
District 3 3 30 2 3	District 3 3
No. 1. 3 3 2 2 3 3 3	No. 1. 3 3 2
My Beh. W. Light	My Colo
Maryford Co.	Tolland bo.
Hartford 4290 5402 141	Folland 112 129 10
Avon 101 143 1	Andover 52 41 5
Berlin 246 243 14	Bolton 44 62 10
Bloomfield 147 160 16	Columbia 83. 86 6
Bristol 749 741 40 1	Coventry 176 198 18
Burlington 95 133 3	Ellington 101 17511
Canton 301 220 10	Sebron 132 85 7
Cast Granby 83 91 1	Mansfield 169 162 18
East-Startford 372 438 12	Somers 160 108 6
Cast Windsor 281 276 15	Stafford 378 372 37
Enfield 582 503 47	Union 45 45 6
Farmington 307 320 10	Vernon 701 793 36
Glastonbury 42532224	Willington 116 66 6
Granby 184 111 10	22692322145
Hartland 75 59 1	
Manchester 672 494 44 1 1 1	
Mailborough 39 40 3	
New Britain 1467 1840 85 1 44 Newinaton 88 93 4	
Newington 88 93 7 Plainville 218 206 20	
Rocky Hill 83 13.0 1	
Simsbury 240 125 19	
Southington 585 547 37	
South Windson 180 172 12	
Suffield: 363 274 20	
Mest Kariford 244 90 8	
Wethersfield 262 126	
Mindson 326 276 35	
Windson Docks/184 298 6	
1318913873643 2 45 1 1	

Many Many Many	[Connecticut State Archives, RG 6, Certified Voting Records, Vol 34.] Image courtesy of the Connecticut State Library]
Nov. 1890 2 3 3 3 3 3 3 3 3 3 3 3 3 3 3 3 3 3 3	Olov 1890. M.
District & & & & & & & & & & & & & & & & & & &	District 3 3 8
No. 2 to the state of the state	No. 2. 3 14 2
High of &	Le Ha B
New Staven Co	Middlesex Co
New Staven 6366 8750 194 15	Middletown 1044 1260 60
Waterbury 2124 2742 46	Staddam 256 200 6
Ansonla 949 97740	Chatham 168 23633
Beacon Salls 43 32 7	Chester 162 89 25
Bethany 29 87 1	Clinton 186 111 12
Branford 338 461 11	bromwell 178 191 4
Cheshire 216 203 14	Durham 112 96 12
Derby 495 716 8 East Kaven 111 104 7	East Staddam 253. 214 13
	Össex 27223827
Juilford 296 193 44	Killingworth 51 72
Mamden 316 310 18	Middlefield 102 57 19
Madison 189 113 7	Old Saybrook 147 102 1
Meriden 1935 2502 130	Sortland 429 225 10
Middlebury 63 42 13	Saybrook 181 88 15
Mailford 379 443 9	Nestbrook 102 42 18
Nangatuck 370 640 32	36433251 255
North Branford 106 76 8	
North Naven 213 124 38	
Orange 435 399 19 1	
Oxford 99 88 3	
Several 301 31 8	
Seymour 356 263 28. Southbury 123 118 2	
Mallingford 44259718  Molcott: 50 35 1	
Woodbridge 99 648	
16193 20116 414 15 1	

Les the second s	[Connecticut State Archives, RG 6, Certified Voting Records, Vol 34.] Image courtesy of the Connecticut State Library]
Nov. 1890 3 3 3 3	Nov. 1890 3 3 3
Original & Box 3	
District 3 min	District on in the state of the
1 2 2 2 3 3 3 3 3 3 3 3 3 3 3 3 3 3 3 3	Me of the second
New Dondon Co.	Windham Co.
New London 1140 1073 107 2	Brooklyn 153 150 18
Nouvich 2085 2025 61	Ashford 98 125 4
Boznah 88 106 4	Canterbury 88 133 18
Colchester 294 271 11	Chaplin 58 63 4
Gast Dyme 211 172 22	Eastford 85 59 7
Tranklin 67 53 5	Stampton 85 70 8
Griswold 251 242 7	Hillingly 547 371 29
Groton 494 516 40	Slainfilled 399 271 4
Debanos 193 128 30	Compret 132 61 8
Loedyard 103 119 6	Julnam 511 332 12
	Scotland 72 43 7
	Sterling 114 96 6
Montville 246 268 4	Thompson 287 176 6 1
Nouth Stonington 212 126 3	Mindham 751 733 80
Old Dyme 120 116 4	Woodstock 293 105 17
Oneston 274 290 7 Salem 76 53 3	3673 2788 225 1
Storington 502 631 96	
Voluntown 106 84	
Waterford 198 264 45	
6868 6761 470 2	
167	

Avov. 1890 District No. 4	Thedrick Miles Robert E. De Horest Dyman D. Baldwin Robert B. Delaskon Robert B. Songstaff God: De Fout	[Connecticut State Archives, RG 6, Certified Voting Records, Vol 34.] Image courtesy of the Connecticut State Library]  [Mov. 1890]  [Quitaict
Danbury Bethel Brookfield Darien Easton Fairfield Greenwich Monroe Mew Gamaan New Fairfield Newtown Jouralk Bedding Ridgefield Sharman Stamford Strafford Grumbull	393 266 35 101 132 5 V 288 253 21	Ditchfield 259 33417 Derkhamsted 131 112 1 Deskhamsted 131 12 12 Colebrook 93 97 4 Conwall 122 138 16 Desken 80 90 5 Nauvinton 112 76 15 Neint 146 130 11 Novinton 112 76 15 Neint 146 130 11 Novinton 147 120 11 Novinton 389 23 5 Novintolo 147 120 11 Novintolo 131 3 Novintolo 198 189 44 Novintolo 198 171 3 Ilhomaton 311 302 26 Journaton 198 271 3 Ilhomaton 311 302 26 Journaton 198 175 16 Nathington 196 175 16 Nathington 196 175 16 Nathington 196 175 16 Nathington 187 174 28 Novintolo 197 174 28 Novintolo 198 174 18





[Connecticut State Archives, RG 6, Certified Voting Records, Vol 34.] State of Connecticut Office of the Secretary We the undersigned having canvassed the returns of the presiding officers of the electors meetings in the lowns comprising the several Congressional Districts of this State, hereby declare the following named persons elected Representatives in the 53rd, Congress of the United States District Number 1. Dewis Sperry " 2 James P. Pigott.
" 3 Charles A. Russell
" 4 Robert E. De Forest Blow Mount Theasurer Prinholas Stant Comptroller